

1

ENTER.HUB LAP peer reviews. Final integration workshop, Łódź, PL

9th -10th of October, 2014





AN URBACT II PROJECT

PORTO-CAMPANHÃ national speed train hub



more urban centrality

degraded area empty of functions

2

proposed solutions

needs problem setting

decision making

 road passenger terminal

improve accessibility
towards city center

call the attention of local stakeholders

facilitate/ support local stakeholders initiatives





ULSG - URBACT LOCAL SUPPORT GROUP ROLE



Local government

Municipality of Porto

 Coordinate the different sectors involved in development of the area

 Encourage participation in decisionmaking processes

Local stakeholders

Porto Social Foundation

Military Museum/ STOP Centre music halls

António Carneiro Museum

CERES flour and other warehouses

'Águas do Porto'

Non-governmental Organizations 'Mira' Exhibition centre 'Forum Mira'

'Plano Geométrico'

 shaped several programs for local actions as public space 'enterprises'



Connecting cities Building successes





3

5 MEETINGS

- 1 st governance/ participation
- 2nd economy
- 3rd new technologies
- 4th urban planning and regeneration



5th - mobility







AN URBACT II PROJECT



HUB AS AN URBAN CENTRALITY

In our days it is not possible to think that large scale urban interventions might, in the short or even medium term, be levers for developing a new urban centrality, even motivated by the accessibility provide by a speed train national interface.

Hence, in the case of Porto, the main issue is potentialise the interface as a catalyst for urban regeneration in its immediate surroundings



GENERAL OBJECTIVES



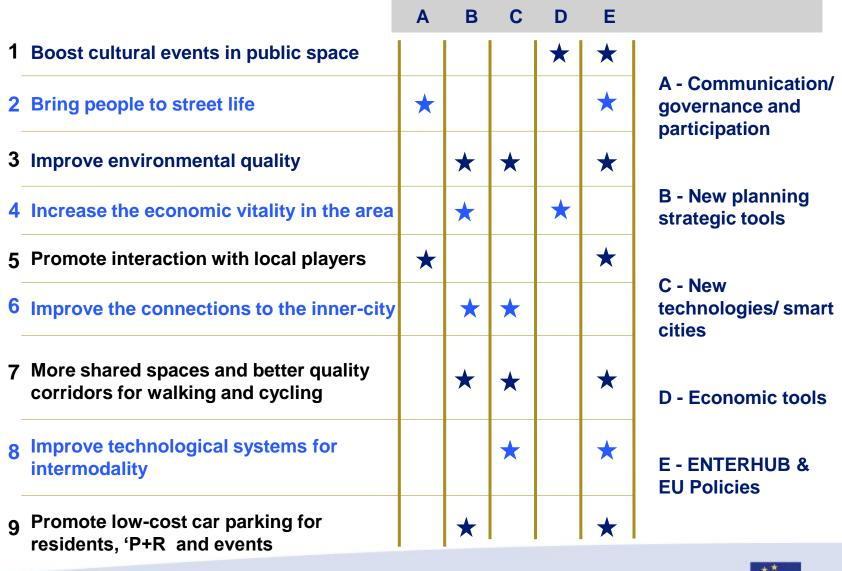


SPECIFIC OBJECTIVES



Connecting cities Building successes

6









JUSTINO TEIXEIRA street

Pinto Bassa str. Heroismo Str. Nova Sintra Influence area

PINTO BESSA street



Improving infrastructure for soft modes and environmental qualification

HEROÍSMO street





ACTIONS









CYCLEWAYS &

PRIVATE PARKING NETWORK

whose locations are not yet defined



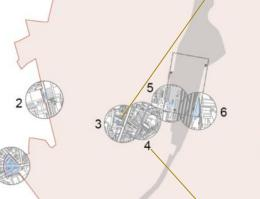
LOW SPEED ZONES



ACTIONS

AN URBACT II PROJECT

'FRONT DOOR' STREET PLATFORMS



Boundary LAP

Interface doors

1

- *Front Door' Street Platforms 1 Soares dos Reis Plaza
- 2 Camilo Avn./ António Carneiro Str.
- 3 Padre António Vieira Street
- 4 Mira Flór Street 5 Estação Square
- 6 Pinheiro de Campanhã Street
- 7 Corujeira Garden





TEMPORARY STREET TRANSFORMATION





PERMANENT EVENTS PLATFORM AND ARTIST RESIDENCES

MOBILITY AND CITIZENSHIP PROJECTS







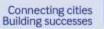
ACTIONS

11



INFORMATION SYSTEM BETWEEN SPEED TRAIN HUB AND LAP AREA





AN URBACT II PROJECT





PRELIMINARY GANTT CHART: *actions and timetable*

ACTIONS		2015 2016				016	20			2017			2018				2019			2020				2021				2022			
	Q1	Q2 (23 Q4	4 Q1	Q2	Q3	Q4	Q1	Q2	Q3	Q4	Q1	Q2	Q3	Q4 (21	Q2 G		Q4 (ג1	Q2	Q3	Q4	Q1	Q2	Q3	Q4	Q1	Q2	Q3	Q4
Front Door Street Platforms												10 Pr	rojects																		
Greening Ring Road Territory																															
Heroismo Axis																															
Multimodal Quality Corridors						Herois	mo and	Padr	e Antó	nio Vie	eira St	r.																			
Cycleways & Greenways						Heroisi	mo and	Padr	e Antó	nio Vie	eira St	r.																			
Low Speed Zones						Mira Fl	or Side	Stree	et and	Street																					
Private Parking Network																															
 Justino Teixeira Axis 					1					-																					
Multimodal Quality Corridors										Justir	no Tei	keira S	Str.																		
Low Speed Zones								Two	Island	s' Soc	ial Ho	using																			
Private Parking Network																															
Bonjoia Axis										-				L,																	
Multimodal Quality Corridors														Mor	nte Bela	and I	Bonjoia	Str.													
Cycleways & Greenways														Bor	njoia Str.																
Low Speed Zones												Pa	rt of Pinl	heiro	de Cam	panh	ã side s	tr. ar	nd str.												
Private Parking Network																															
Pinto Bessa Axis														-																	
Multimodal Quality Corridors																		Pi	nto Bes	ssa S	Str.										
Cycleways & Greenways															F	art of	f Pinto E	lessa	a Str.												
Low Speed Zones																	Lomb	a nei	ighborh	ood											
Private Parking Network																															
Freixo Axis																															
Multimodal Quality Corridors																				Fre	eixo S	tr.									
Low Speed Zones																					E	East (N	loeda) and	West	of Freix	o str. r	neighbo	rhood		
Private Parking Network																															
Information System Between HUB - LAP area					-	-		i																							
Mobility and Citizenship Project					-	3 or 4	4 Proje	cts																							
Electric Bus-shuttle Connection					-																										
Permanent Events Platform and Artist Residences																															
Road Passenger Terminal			_			-																									







uropean Unior







Implementation and monitoring



STRENGTHS

• Strong accessibility of the area by public transport, strong intermodality and good connections by different modes of transport at different spatial scales: urban, metropolitan, regional and national. Direct connection to the airport by metro.

Availability demonstrated by a set of local agents with the will and capacity to boost inexpensive projects, with social and territorial cohesion relevance of the LAP area, improving its cultural profile

• Existence of a design for a new road passenger terminal, located inside the Campanhã HUB associated with the URBACT program which defines an integrated strategy for the area.

OPPORTUNITIES

• Availability of land for new urbanization and large number of empty manufacturing/ storage spaces or with residual activity, waiting for new uses and investment that can take advantage of this situation.

• Prices of land and empty buildings cheaper than in the rest of the city can attract investment for

lower cost projects that will benefit from the excellent multimodal accessibility.
Possibility of being able to benefit from a north-south urban axis that improve the connections to the centrality of Antas-Dragão (Avenue), offering a direct connection to the Campanhã Interface as opposed to the trend for the entire eastern part of the city being connected in a 'comb' layout to the Combatentes Avenue.

• Greater residential mobility motivated by the greater weight of the rental market compared with other areas of the city.

• Existence of conditions capable of generating new types of management of public space that greatly reduces the presence of low parking turnover encouraging multimodality and environmental qualification.

• Incorporation of new information technologies capable of supporting a highly efficient and innovative urban management due to the issues involved.

WEAKNESSES

AP area may prove to be an attractive area for alternative activities that are based on lower

and lower installation costs, particularly in the cultural and nightlife component, benefiting from the

proximity to downtown Porto in terms of accessibility by public transport (train and metro)

· Attraction of new labour-intensive and more space consuming activities (call centers, for example) that

can benefit from the good accessibility by public transport

 Possibility of the municipal management bureau regard as beneficial the deployment of a careful action which may increase the building capabilities provided by the planning tools, increasing the attractiveness

of the area for investments with lower commercial margins or fostering the anticipation of initiatives that would otherwise be slower to implement.

Deepening of intermodality in the current interface with the implementation of the bus termina

whose design is under development by the Metropolitan Transportation Authority

crease quality of life and territorial equity, if proven the suitability of the interventio

model that supports it

The implementation of the actions set out in LAP could facilitate an acceleration of economic dyr

• Weak economic activity in the area largely resulting from the drastic reduction of the importance of freight transport by rail occurred in the last 50 years; the metropolitan logistics was relocated to adjacent areas of the sea port, airport and associated bus terminals.

• Poor qualification of the urban fabric surrounding the Interface characterized by bad condition and excessive vacant housing, with predominance of social housing.

Difficulties of social integration of the local population.

• The inner urban spaces to the main axes of the area kept a rural road network pattern, which hampers the internal accessibility and reduces its attractiveness for new projects.

Excessive fragmentation of the territory caused by rail and road corridors (highways) which makes difficult the cross-connections between both, with particular problems in the functioning of the Freixo Street, whose alternatives aren't easy to establish.
 Difficulty linking the NW front of Railway Station (high elevation ground) with the Douro margins (low elevation ground) which requires a split between the platform interface and the tourist and recreational component associated with the river corridor.

HREATS

 Unavailability of public budgets to perform structural Investment capable of generating strong signals about the potential of urban rehabilitation of the area.

Contraction in private investment that difficult the creation of new dynamic in the area and able to seize the existing availability of urban projects.
Risk of the low interaction of the different players with the municipality, as the momentum created by the URBACT slows down.

• Excessive dependence of the area on the residential function whereas it presents standards of wellbeing below the city average.

• Strong aridity of urban territory in terms of afforestation which does not favour the amenities of the conditions of its operation and landscape, motivated by the tough characteristics of the terrain.





AN URBACT II PROJECT

Conclusions | SWOTT

STRENGTHS

• Strong accessibility of the area by public transport, strong intermodality and good connections by different modes of transport at different spatial scales: urban, metropolitan, regional and national. Direct connection to the airport by metro.

program which defines an integrated strategy for the area.

OPPORTUNITIES

 Availability of land for new urbanization and large number of empty manufacturing/ storage spaces or with residual activity, waiting for new uses and investment that can take advantage of this situation.

• Prices of land and empty buildings cheaper than in the rest of the city can attract investment for

lower cost projects that will benefit from the excellent multimodal accessibility.
Possibility of being able to benefit from a north-south urban axis that improve the connections to the centrality of Antas-Dragão (Avenue), offering a direct connection to the Campanhã Interface as opposed to the trend for the entire eastern part of the city being connected in a 'comb' layout to the Combatentes Avenue.

• Greater residential mobility motivated by the greater weight of the rental market compared with other areas of the city.

• Existence of conditions capable of generating new types of management of public space that greatly reduces the presence of low parking turnover encouraging multimodality and environmental qualification.

• Incorporation of new information technologies capable of supporting a highly efficient and innovative urban management due to the issues involved.

WEAKNESSES

area for alternative activities that are based on lower re

larly in the cultural and nightlife component, benefiting from the

terms of accessibility by public transport (train and metro)

lality and

al scales:

airport by

apacity to

can benefit from the good accessibility by public transpor

 Possibility of the municipal management bureau regard as beneficial the deployment of a careful action which may increase the building capabilities provided by the planning tools, increasing the attractiveness

of the area for investments with lower commercial margins or fostering the anticipation of initiatives that would otherwise be slower to implement.

Deepening of intermodality in the current interface with the implementation of the bus termina

whose design is under development by the Metropolitan Transportation Authorit

rease quality of life and territorial equity, if proven the suitability of the interventi

The implementation of the actions set out in LAP could facilitate an acceleration of economic dy

• Weak economic activity in the area largely resulting from the drastic reduction of the importance of freight transport by rail occurred in the last 50 years; the metropolitan logistics was relocated to adjacent areas of the sea port, airport and associated bus terminals.

• Poor qualification of the urban fabric surrounding the Interface characterized by bad condition and excessive vacant housing, with predominance of social housing.

Difficulties of social integration of the local population.

• The inner urban spaces to the main axes of the area kept a rural road network pattern, which hampers the internal accessibility and reduces its attractiveness for new projects.

Excessive fragmentation of the territory caused by rail and road corridors (highways) which makes difficult the cross-connections between both, with particular problems in the functioning of the Freixo Street, whose alternatives aren't easy to establish.
 Difficulty linking the NW front of Railway Station (high elevation ground) with the Douro margins (low elevation ground) which requires a split between the platform interface and the tourist and recreational component associated with the river corridor.

HREATS

 Unavailability of public budgets to perform structural Investment capable of generating strong signals about the potential of urban rehabilitation of the area.

Contraction in private investment that difficult the creation of new dynamic in the area and able to seize the existing availability of urban projects.
Risk of the low interaction of the different players with the municipality, as the momentum created by the URBACT slows down.

• Excessive dependence of the area on the residential function whereas it presents standards of wellbeing below the city average.

• Strong aridity of urban territory in terms of afforestation which does not favour the amenities of the conditions of its operation and landscape, motivated by the tough characteristics of the terrain.





STRENGTHS

• Strong accessibility of the area by public transport, strong intermodality and good connections by different modes of transport at different spatial scales: urban, metropolitan, regional and national. Direct connection to the airport by metro.

Availability demonstrated by a set of local agents with the will and capacity to boost inexpensive projects, with social and territorial cohesion relevance of the LAP area, improving its cultural profile

• Existence of a design for a new road passenger terminal, located inside the Campanhã HUB associated with the URBACT program which defines an integrated strategy for the area.

OPPORTUNITIES

 Availability of land for new urbanization and large number of empty manufacturing/ storage spaces or with residual activity, waiting for new uses and investment that can take advantage of this situation.

• Prices of land and empty buildings cheaper than in the rest of the city can attract investment for

lower cost projects that will benefit from the excellent multimodal accessibility.
Possibility of being able to benefit from a north-south urban axis that improve the connections to the centrality of Antas-Dragão (Avenue), offering a direct connection to the Campanhã Interface as opposed to the trend for the entire eastern part of the city being connected in a 'comb' layout to the Combatentes Avenue.

• Greater residential mobility motivated by the greater weight of the rental market compared with other areas of the city.

• Existence of conditions capable of generating new types of management of public space that greatly reduces the presence of low parking turnover encouraging multimodality and environmental qualification.

• Incorporation of new information technologies capable of supporting a highly efficient and innovative urban management due to the issues involved.

WEAKNESSES

area may prove to be an attractive area for alternative activities that are based on lowe

and lower installation costs, particularly in the cultural and nightlife component, benefiting from the

proximity to downtown Porto in terms of accessibility by public transport (train and metro)

· Attraction of new labour-intensive and more space consuming activities (call centers, for example) that

can benefit from the good accessibility by public transport

 Possibility of the municipal management bureau regard as beneficial the deployment of a careful action which may increase the building capabilities provided by the planning tools, increasing the attractiveness

of the area for investments with lower commercial margins or fostering the anticipation of initiatives that would otherwise be slower to implement.

Deepening of intermodality in the current interface with the implementation of the bus termina

whose design is under development by the Metropolitan Transportation Authority

crease quality of life and territorial equity, if proven the suitability of the interventio

model that supports it

The implementation of the actions set out in LAP could facilitate an acceleration of economic dy

• Weak economic activity in the area largely resulting from the drastic reduction of the importance of freight transport by rail occurred in the last 50 years; the metropolitan logistics was relocated to adjacent areas of the sea port, airport and associated bus terminals.

> corridors (highways) which makes difficult the cross-connections between both, with particular problems in the functioning of the Freixo Street, whose alternatives aren't easy to establish. • Difficulty linking the NW front of Railway Station (high elevation ground) with the Douro margins (low elevation ground) which requires a split between the platform interface and the tourist and recreational component associated with the river corridor.

HREATS

 Unavailability of public budgets to perform structural Investment capable of generating strong signals about the potential of urban rehabilitation of the area.

Contraction in private investment that difficult the creation of new dynamic in the area and able to seize the existing availability of urban projects.
Risk of the low interaction of the different players with the municipality, as the momentum created by the URBACT slows down.

• Excessive dependence of the area on the residential function whereas it presents standards of wellbeing below the city average.

• Strong aridity of urban territory in terms of afforestation which does not favour the amenities of the conditions of its operation and landscape, motivated by the tough characteristics of the terrain.





STRENGTHS

• Strong accessibility of the area by public transport, strong intermodality and good connections by different modes of transport at different spatial scales: urban, metropolitan, regional and national. Direct connection to the airport by metro.

Availability demonstrated by a set of local agents with the will and capacity to boost inexpensive projects, with social and territorial cohesion relevance of the LAP area, improving its cultural profile

• Existence of a design for a new road passenger terminal, located inside the Campanhã HUB associated with the URBACT program which defines an integrated strategy for the area.

OPPORTUNITIES

• Availability of land for new urbanization and large number of empty manufacturing/ storage spaces or with residual activity, waiting for new uses and investment that can take advantage of this situation.

connection to the Campanhã Interface as opposed to the trend for the entire eastern part of the city being connected in a 'comb' layout to the Combatentes Avenue.

• Greater residential mobility motivated by the greater weight of the rental market compared with other areas of the city.

• Existence of conditions capable of generating new types of management of public space that greatly reduces the presence of low parking turnover encouraging multimodality and environmental qualification.

• Incorporation of new information technologies capable of supporting a highly efficient and innovative urban management due to the issues involved.

WEAKNESSES

area may prove to be an attractive area for alternative activities that are based on lo

and lower installation costs, particularly in the cultural and nightlife component, benefiting from the

proximity to downtown Porto in terms of accessibility by public transport (train and metro)

Attraction of new labour-intensive and more space consuming activities (call centers, for example) that

can benefit from the good accessibility by public transpor

 Possibility of the municipal management bureau regard as beneficial the deployment of a careful action which may increase the building capabilities provided by the planning tools, increasing the attractiveness

of the area for investments with lower commercial margins or fostering the anticipation of initiatives that

model that supports it

accessibility.

s that improve

tions set out in LAP could facilitate an acceleration of economic dy

e and territorial equity, if proven the suitability of the interventi

• Weak economic activity in the area largely resulting from the drastic reduction of the importance of freight transport by rail occurred in the last 50 years; the metropolitan logistics was relocated to adjacent areas of the sea port, airport and associated bus terminals.

• Poor qualification of the urban fabric surrounding the Interface characterized by bad condition and excessive vacant housing, with predominance of social housing.

Difficulties of social integration of the local population.

• The inner urban spaces to the main axes of the area kept a rural road network pattern, which hampers the internal accessibility and reduces its attractiveness for new projects.

Excessive fragmentation of the territory caused by rail and road corridors (highways) which makes difficult the cross-connections between both, with particular problems in the functioning of the Freixo Street, whose alternatives aren't easy to establish.
 Difficulty linking the NW front of Railway Station (high elevation ground) with the Douro margins (low elevation ground) which requires a split between the platform interface and the tourist and recreational component associated with the river corridor.

HREATS

 Unavailability of public budgets to perform structural Investment capable of generating strong signals about the potential of urban rehabilitation of the area.

Contraction in private investment that difficult the creation of new dynamic in the area and able to seize the existing availability of urban projects.
Risk of the low interaction of the different players with the municipality, as the momentum created by the URBACT slows down.

• Excessive dependence of the area on the residential function whereas it presents standards of wellbeing below the city average.

• Strong aridity of urban territory in terms of afforestation which does not favour the amenities of the conditions of its operation and landscape, motivated by the tough characteristics of the terrain.



19



STRENGTHS

• Strong accessibility of the area by public transport, strong intermodality and good connections by different modes of transport at different spatial scales: urban, metropolitan, regional and national. Direct connection to the airport by metro.

Availability demonstrated by a set of local agents with the will and capacity to boost inexpensive projects, with social and territorial cohesion relevance of the LAP area, improving its cultural profile

• Existence of a design for a new road passenger terminal, located inside the Campanhã HUB associated with the URBACT program which defines an integrated strategy for the area.

OPPORTUNITIES

• Availability of land for new urbanization and large number of empty manufacturing/ storage spaces or with residual activity, waiting for new uses and investment that can take advantage of this situation.

• Prices of land and empty buildings cheaper than in the rest of the city can attract investment for

lower cost projects that will benefit from the excellent multimodal accessibility.
Possibility of being able to benefit from a north-south urban axis that improve the connections to the centrality of Antas-Dragão (Avenue), offering a direct connection to the Campanhã Interface as opposed to the trend for the entire eastern part of the city being connected in a 'comb' layout to the Combatentes Avenue.

• Greater residential mobility motivated by the greater weight of the rental market compared with other areas of the city.

• Existence of conditions capable of generating new types of management of public space that greatly reduces the presence of low parking turnover encouraging multimodality and environmental qualification.

• Incorporation of new information technologies capable of supporting a highly efficient and innovative urban management due to the issues involved.

WEAKNESSES

area may prove to be an attractive area for alternative activities that are based on lowe

and lower installation costs, particularly in the cultural and nightlife component, benefiting from the

proximity to downtown Porto in terms of accessibility by public transport (train and metro)

· Attraction of new labour-intensive and more space consuming activities (call centers, for example) that

can benefit from the good accessibility by public transport

 Possibility of the municipal management bureau regard as beneficial the deployment of a careful action which may increase the building capabilities provided by the planning tools, increasing the attractiveness

of the area for investments with lower commercial margins or fostering the anticipation of initiatives that would otherwise be slower to implement.

Deepening of intermodality in the current interface with the implementation of the bus termina

whose design is under development by the Metropolitan Transportation Authority

model that supports it

The implementation of the actions set out in LAP could facilitat

crease quality of life and territorial equity, if proven the

• Weak economic activity in the area largely resulting from the drastic reduction of the importance of freight transport by rail occurred in the last 50 years; the metropolitan logistics was relocated to adjacent areas of the sea port, airport and associated bus terminals.

• Poor qualification of the urban fabric surrounding the Interface characterized by bad condition and excessive vacant housing, with predominance of social housing.

Difficulties of social integration of the local population.

• The inner urban spaces to the main axes of the area kept a rural road network pattern, which hampers the internal accessibility and reduces its attractiveness for new projects.

Excessive fragmentation of the territory caused by rail and road corridors (highways) which makes difficult the cross-connections between both, with particular problems in the functioning of the Freixo Street, whose alternatives aren't easy to establish.
 Difficulty linking the NW front of Railway Station (high elevation ground) with the Douro margins (low elevation ground) which requires a split between the platform interface and the tourist and recreational component associated with the river corridor.

HREATS

Contraction in private investment that difficult the creation of new dynamic in the area and able to seize the existing availability of urban projects.

as the momentum created by the UKBACT slows down.

• Excessive dependence of the area on the residential function whereas it presents standards of wellbeing below the city average.

• Strong aridity of urban territory in terms of afforestation which does not favour the amenities of the conditions of its operation and landscape, motivated by the tough characteristics of the terrain.



Connecting cities Building successes

20

STRENGTHS

• Strong accessibility of the area by public transport, strong intermodality and good connections by different modes of transport at different spatial scales: urban, metropolitan, regional and national. Direct connection to the airport by metro.

Availability demonstrated by a set of local agents with the will and capacity to boost inexpensive projects, with social and territorial cohesion relevance of the LAP area, improving its cultural profile

• Existence of a design for a new road passenger terminal, located inside the Campanhã HUB associated with the URBACT program which defines an integrated strategy for the area.

OPPORTUNITIES

• Availability of land for new urbanization and large number of empty manufacturing/ storage spaces or with residual activity, waiting for new uses and investment that can take advantage of this situation.

• Prices of land and empty buildings cheaper than in the rest of the city can attract investment for

lower cost projects that will benefit from the excellent multimodal accessibility.
Possibility of being able to benefit from a north-south urban axis that improve the connections to the centrality of Antas-Dragão (Avenue), offering a direct connection to the Campanhã Interface as opposed to the trend for the entire eastern part of the city being connected in a 'comb' layout to the Combatentes Avenue.

• Greater residential mobility motivated by the greater weight of the rental market compared with other areas of the city.

• Existence of conditions capable of generating new types of management of public space that greatly reduces the presence of low parking turnover encouraging multimodality and environmental qualification.

• Incorporation of new information technologies capable of supporting a highly efficient and innovative urban management due to the issues involved.

WEAKNESSES

The LAP area may prove to be an

attractive area for alternative

activities that are based on lower

rents and lower installation costs,

particularly in the cultural and nightlife component, benefiting

from the proximity to downtown

Porto in terms of accessibility by

public transport (train and metro).

ncrease quality of life and territorial equity, if proven the suitability of the interve

• Weak economic activity in the area largely resulting from the drastic reduction of the importance of freight transport by rail occurred in the last 50 years; the metropolitan logistics was relocated to adjacent areas of the sea port, airport and associated bus terminals.

• Poor qualification of the urban fabric surrounding the Interface characterized by bad condition and excessive vacant housing, with predominance of social housing.

Difficulties of social integration of the local population.

• The inner urban spaces to the main axes of the area kept a rural road network pattern, which hampers the internal accessibility and reduces its attractiveness for new projects.

Excessive fragmentation of the territory caused by rail and road corridors (highways) which makes difficult the cross-connections between both, with particular problems in the functioning of the Freixo Street, whose alternatives aren't easy to establish.
 Difficulty linking the NW front of Railway Station (high elevation ground) with the Douro margins (low elevation ground) which requires a split between the platform interface and the tourist and recreational component associated with the river corridor.

HREATS

 Unavailability of public budgets to perform structural Investment capable of generating strong signals about the potential of urban rehabilitation of the area.

Contraction in private investment that difficult the creation of new dynamic in the area and able to seize the existing availability of urban projects.
Risk of the low interaction of the different players with the municipality, as the momentum created by the URBACT slows down.

• Excessive dependence of the area on the residential function whereas it presents standards of wellbeing below the city average.

• Strong aridity of urban territory in terms of afforestation which does not favour the amenities of the conditions of its operation and landscape, motivated by the tough characteristics of the terrain.



Connecting cities Building successes

European Union